Introduced by the Council President at the request of the Mayor:

ORDINANCE 2024-

1

2

3

4

5

6

7

8

9

10

11

12

13

14

15

16

17

18

19

20

21

22

AN ORDINANCE CLOSING AND ABANDONING AND/OR DISCLAIMING A PORTION OF AN OPENED AND IMPROVED ALLEY, ESTABLISHED IN THE PLAT OF HENDRICKS SUBDIVISION OF HOMESTEAD TRACT SOUTH JACKSONVILLE, AS RECORDED IN PLAT BOOK 2, PAGE 8 OF THE CURRENT PUBLIC RECORDS OF DUVAL COUNTY, FLORIDA, LOCATED IN COUNCIL DISTRICT 5, AT THE REQUEST OF KAREN HIRSHBERG AND G.I.S. HOLDINGS, INC., SUBJECT TO RESERVATION UNTO THE CITY OF JACKSONVILLE OF AN ALL UTILITIES, FACILITIES AND ACCESS EASEMENT OVER THE CLOSURE AREA; PROVIDING FOR APPROVAL SUBJECT TO CONDITIONS; WAIVING COUNCIL RULE 3.107 (REINTRODUCTION OF BILLS) COUNCIL RULES, AS TO THE REQUIREMENT THAT AN ORDINANCE THAT FAILED PASSAGE NOT BE REINTRODUCED FOR TWELVE MONTHS; PROVIDING AN EFFECTIVE DATE.

WHEREAS, on January 10, 2023, quasi-judicial Ordinance 2023-007 was introduced to Council to consider a request to rezone property located at 1004 Hendricks Avenue, 1454 and 0 Prudential Drive, and 0 Home Street in the Southbank area of Downtown Jacksonville; and

WHEREAS, associated with Ordinance 2023-007 was a request to close and abandon an adjacent alley, which was filed as Ordinance 2023-213 (the "Alley Closure Legislation"); and

30 WHEREAS, the Alley Closure Legislation was denied by the Council
31 on June 27, 2023 along with a denial of Ordinance 2023-007 through a

1 nine (9) to nine (9) tie vote; and

18

2 WHEREAS, Council Rule 4.601 requires a "majority vote" by the 3 voting Council members in order to take affirmative action on all 4 legislation; and

5 WHEREAS, an interpretation of the nine (9) to nine (9) tie vote 6 on Ordinance 2023-007, in conjunction with the "majority vote" 7 language of Council Rule 4.601, resulted in a denial of Ordinance 8 2023-007 because of its failure to obtain a majority vote in support 9 of the rezoning request; and

WHEREAS, the applicant challenged the Council's action, resulting in a settlement agreement being reached between the parties, which contemplated the filing of legislation for Council to consider this alley closure application along with a modified rezoning proposal which is pending before the Council as Ordinance 2024-152; and

WHEREAS, the settlement agreement only requires the filing of this legislation and does not in any way require a particular outcome in Council's consideration of this Ordinance; now therefore,

BE IT ORDAINED by the Council of the City of Jacksonville:

Section 1. Closure and Abandonment. A portion of an opened 19 20 and improved alley, established in the Plat of Hendricks Subdivision of Homestead Tract South Jacksonville, as recorded in Plat Book 2, 21 22 Page 8 of the current public records of Duval County, Florida, located 23 in Council District 5, a depiction and description of which is 24 attached hereto as **Exhibit 1** and incorporated herein by this 25 reference, is hereby closed and abandoned and/or disclaimed as an alley at the request of Karen Hirshberg and G.I.S. Holdings, Inc. 26 27 (the "Applicants"); provided however, there is reserved unto the City of Jacksonville ("City") an all utilities, facilities and access 28 29 easement on, over, under, through and across the closure area for ingress and egress and for all utilities and facilities, so as to 30 provide the City with continued access to repair and maintain its 31

- 2 -

1 utilities and facilities in the area.

The Applicants paid the closure application fee of \$2,091.00 and this sum has been deposited into the City's General Fund. This closure request was reviewed and approved by the various city, state, and utility agencies that might have an interest in the alley and there were no objections to the Applicants' request; provided that, the Downtown Investment Authority's approval of this closure is contingent upon the Council's passage of Ordinance 2024-152.

9 Section 2. Purpose. The Applicants own properties 10 adjacent to the closure area (R.E. Nos. 080290-0000 and 080297-0000) 11 and have requested this closure to allow for a mixed-use development 12 on the adjacent parcels.

13 Section 3. Hold Harmless Covenant. The closure and abandonment by the City of its interests in the alley described herein 14 15 is subject to each Applicants' execution and delivery to the City of a Hold Harmless Covenant, in substantially the same form attached 16 17 hereto as **Exhibit 2** and incorporated herein by this reference. Accordingly, the closure and abandonment of the alley shall not be 18 19 recorded in the public records until execution and delivery to the 20 City by each Applicant of the required Hold Harmless Covenant.

Section 4. Waiver of Council Rule 3.107 (Reintroduction of 21 22 Bills), Council Rules. Council Rule 3.107 (Reintroduction of Bills), 23 Part 1 (General Rules), Chapter 3 (Legislation), is hereby waived as 24 to the requirement that an ordinance shall not be reintroduced at Council until at least twelve months from the date of the Council 25 meeting at which it failed passage. A waiver of Council Rule 3.107 26 27 is being requested because the alley closure is associated with a 28 modified rezoning application being considered by the Council as a 29 result of a settlement agreement to resolve a zoning challenge.

30 Section 5. Effective Date. This Ordinance shall become 31 effective upon signature by the Mayor or upon becoming effective

- 3 -

1	without the Mayor's signature.
2	
3	Form Approved:
4	
5	
6	Office of General Counsel
7	Legislation prepared by: Joelle J. Dillard
8	GC-#1615612-v4-Leg_2024Hendricks_Ave_Alley_Closure_(Hirshberg-GIS_Holdings).docx



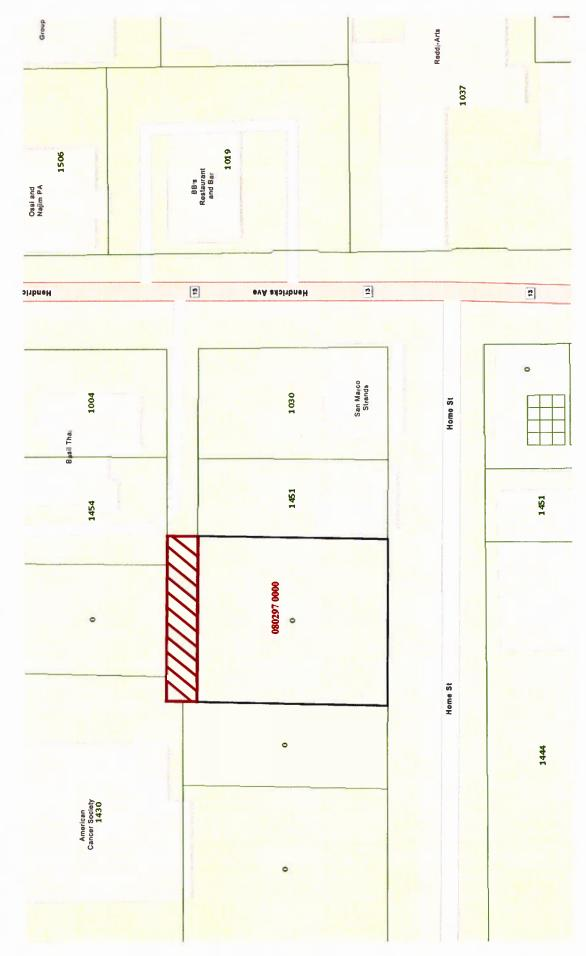



Exhibit 1 Page 1 of 9



Hendricks Ave. Alley Closure RE 080297-0000 Aerial Map

Exhibit 1 Page 2 of 9

LEGAL DESCRIPTION

December 20, 2023

A PORTION OF A 20 FOOT ALLEY, HENDRICKS SUBDIVISION OF HOMESTEAD TRACT SOUTH JACKSONVILLE, AS RECORDED IN PLAT BOOK 2, PAGE 8 OF THE PUBLIC RECORDS OF DUVAL COUNTY, FLORIDA; ALSO LYING IN SECTION 44, TOWNSHIP 2 SOUTH, RANGE 26 EAST, SAID DUVAL COUNTY, FLORIDA; BEING MORE PARTICULARLY DESCRIBED AS FOLLOWS:

COMMENCING AT THE NORTHEAST CORNER OF LOT 5, HENDRICKS SUBDIVISION OF HOMESTEAD TRACT SOUTH JACKSONVILLE, AS RECORDED IN PLAT BOOK 2, PAGE 8 OF THE PUBLIC RECORDS OF DUVAL COUNTY, FLORIDA, SAID POINT ALSO LYING ON THE WESTERLY RIGHT OF WAY LINE OF HENDRICKS AVENUE (A 60 FOOT RIGHT OF WAY AS NOW ESTABLISHED), ALSO BEING A POINT ON THE SOUTH LINE OF A 20 FOOT ALLEY, SAID HENDRICKS SUBDIVISION OF HOMESTEAD TRACT SOUTH JACKSONVILLE; THENCE NORTH 89°46'14" WEST, ALONG SAID SOUTH LINE, A DISTANCE OF 145.13 FEET TO THE **POINT OF BEGINNING**; THENCE NORTH 89°46'14" WEST, CONTINUE ALONG SAID SOUTH LINE, A DISTANCE OF 90.70 FEET TO THE NORTHERLY PROLONGATION OF THE WEST LINE OF THE EAST 18 FEET OF LOT 8, SAID HENDRICKS SUBDIVISION OF HOMESTEAD TRACT SOUTH JACKSONVILLE; THENCE NORTH 89°46'14" EAST, ALONG SAID PROLONGATION AND ALONG SAID WEST LINE, A DISTANCE OF 20.00 FEET TO THE NORTH LINE OF SAID 20 FOOT ALLEY; THENCE SOUTH 89°46'14" EAST, ALONG SAID NORTH LINE, A DISTANCE OF 90.65 FEET; THENCE SOUTH 00°12'03" WEST, A DISTANCE OF 20.00 FEET TO THE NORTH LINE OF SAID 20 FOOT ALLEY; THENCE SOUTH 89°46'14" EAST, ALONG SAID NORTH LINE, A DISTANCE OF 90.65 FEET; THENCE SOUTH 00°12'03" WEST, A DISTANCE OF 20.00 FEET TO THE POINT OF BEGINNING.

TOGETHER WITH:

COMMENCING AT THE NORTHEAST CORNER OF LOT 5, HENDRICKS SUBDIVISION OF HOMESTEAD TRACT SOUTH JACKSONVILLE, AS RECORDED IN PLAT BOOK 2, PAGE 8 OF THE PUBLIC RECORDS OF DUVAL COUNTY, FLORIDA, SAID POINT ALSO LYING ON THE WESTERLY RIGHT OF WAY LINE OF HENDRICKS AVENUE (A 60 FOOT RIGHT OF WAY AS NOW ESTABLISHED), ALSO BEING A POINT ON THE SOUTH LINE OF A 20 FOOT ALLEY, SAID HENDRICKS SUBDIVISION OF HOMESTEAD TRACT SOUTH JACKSONVILLE; THENCE NORTH 89°46'14" WEST, ALONG SAID SOUTH LINE, A DISTANCE OF 127.23 FEET TO THE **POINT OF BEGINNING**; THENCE NORTH 89°46'14" WEST, CONTINUE ALONG SAID SOUTH LINE, A DISTANCE OF 17.90 FEET; THENCE NORTH 00°12'03" EAST, A DISTANCE OF 20.00 FEET; THENCE SOUTH 89°46'14" EAST, A DISTANCE OF 17.99 FEET TO THE NORTHERLY PROLONGATION OF THE EAST LINE OF THE WEST 18 FEET OF LOT 6, SAID HENDRICKS SUBDIVISION OF HOMESTEAD TRACT SOUTH JACKSONVILLE; THENCE SOUTH ADO'27'28" WEST, ALONG SAID PROLONGATION AND ALONG SAID WEST LINE, A DISTANCE OF 20.00 FEET TO THE **POINT OF BEGINNING**.

CONTAINING 2,172 SQUARE FEET (0.05 ACRES), MORE OR LESS.

API DESCRI ES. Y FT R DIFFICI JPO/SUMLY BRANCH

Exhibit 1 Page 3 of 9

SKETCH AND DESCRIPTION OF

A PORTION OF A 20 FOOT ALLEY, HENDRICKS SUBDIVISION OF HOMESTEAD TRACT SOUTH JACKSONVILLE, AS RECORDED IN PLAT BOOK 2, PAGE 8 OF THE PUBLIC RECORDS OF DUVAL COUNTY, FLORIDA; ALSO LYING IN SECTION 44, TOWNSHIP 2 SOUTH, RANGE 26 EAST, SAID DUVAL COUNTY, FLORIDA.

A PORTION OF A 20 FOOT ALLEY, HENDRICKS SUBDIVISION OF HOMESTEAD TRACT SOUTH JACKSONVILLE, AS RECORDED IN PLAT BOOK 2, PAGE 8 OF THE PUBLIC RECORDS OF DUVAL COUNTY, FLORIDA: ALSO LYING IN SECTION 44. TOWNSHIP 2 SOUTH, RANGE 26 EAST, SAID DUVAL COUNTY, FLORIDA, BEING MORE PARTICULARLY DESCRIBED AS FOLLOWS:

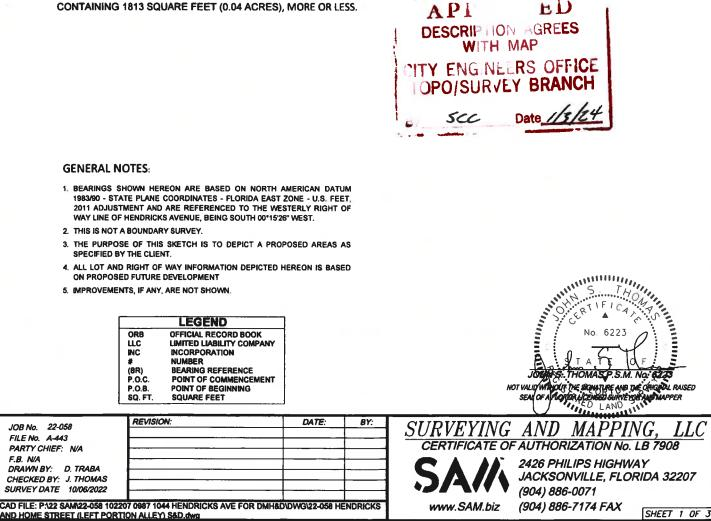
COMMENCING AT THE NORTHEAST CORNER OF LOT 5, HENDRICKS SUBDIVISION OF HOMESTEAD TRACT SOUTH JACKSONVILLE, AS RECORDED IN PLAT BOOK 2, PAGE 8 OF THE PUBLIC RECORDS OF DUVAL COUNTY, FLORIDA, SAID POINT ALSO LYING ON THE WESTERLY RIGHT OF WAY LINE OF HENDRICKS AVENUE (A 60 FOOT RIGHT OF WAY AS NOW ESTABLISHED), ALSO BEING A POINT ON THE SOUTH LINE OF A 20 FOOT ALLEY, SAID HENDRICKS SUBDIVISION OF HOMESTEAD TRACT SOUTH JACKSONVILLE: THENCE NORTH 89°46'14" WEST, ALONG SAID SOUTH LINE, A DISTANCE OF 145.13 FEET TO THE POINT OF BEGINNING; THENCE NORTH 89*46'14" WEST, CONTINUE ALONG SAID SOUTH LINE, A DISTANCE OF 90.70 FEET TO THE NORTHERLY PROLONGATION OF THE WEST LINE OF THE EAST 18 FEET OF LOT 8, SAID HENDRICKS SUBDIVISION OF HOMESTEAD TRACT SOUTH JACKSONVILLE; THENCE NORTH 00°20'33" EAST, ALONG SAID PROLONGATION AND ALONG SAID WEST LINE, A DISTANCE OF 20.00 FEET TO THE NORTH LINE OF SAID 20 FOOT ALLEY; THENCE SOUTH 89°46'14" EAST, ALONG SAID NORTH LINE, A DISTANCE OF 90.65 FEET; THENCE SOUTH 00°12'03" WEST, A DISTANCE OF 20.00 FEET TO THE POINT OF BEGINNING.

CONTAINING 1813 SQUARE FEET (0.04 ACRES), MORE OR LESS.

JOB No. 22-058

FILE No. A-443

PARTY CHIEF: N/A F.R. N/A



Page 4 of 9

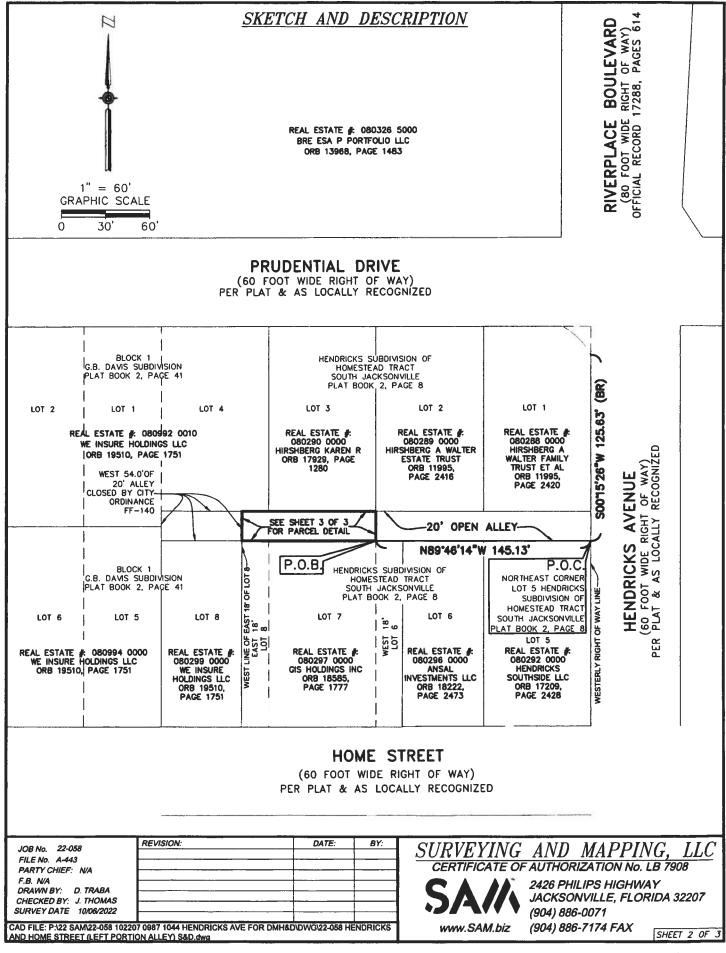


Exhibit 1

Page 5 of 9

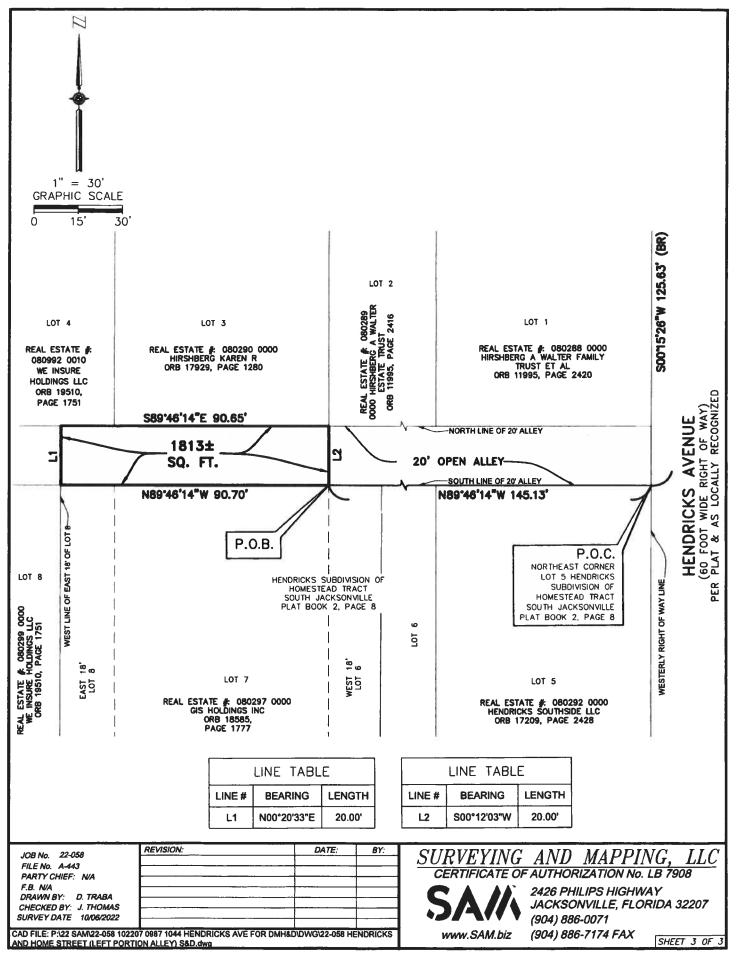


Exhibit 1

Page 6 of 9

<u>SKETCH AND DESCRIPTION OF</u>

A PORTION OF A 20 FOOT ALLEY, HENDRICKS SUBDIVISION OF HOMESTEAD TRACT SOUTH JACKSONVILLE, AS RECORDED IN PLAT BOOK 2, PAGE 8 OF THE PUBLIC RECORDS OF DUVAL COUNTY, FLORIDA; ALSO LYING IN SECTION 44, TOWNSHIP 2 SOUTH, RANGE 26 EAST, SAID DUVAL COUNTY, FLORIDA.

A PORTION OF A 20 FOOT ALLEY, HENDRICKS SUBDIVISION OF HOMESTEAD TRACT SOUTH JACKSONVILLE, AS RECORDED IN PLAT BOOK 2, PAGE 8 OF THE PUBLIC RECORDS OF DUVAL COUNTY, FLORIDA; ALSO LYING IN SECTION 44, TOWNSHIP 2 SOUTH, RANGE 26 EAST, SAID DUVAL COUNTY, FLORIDA; BEING MORE PARTICULARLY DESCRIBED AS FOLLOWS:

COMMENCING AT THE NORTHEAST CORNER OF LOT 5, HENDRICKS SUBDIVISION OF HOMESTEAD TRACT SOUTH JACKSONVILLE, AS RECORDED IN PLAT BOOK 2, PAGE 8 OF THE PUBLIC RECORDS OF DUVAL COUNTY, FLORIDA, SAID POINT ALSO LYING ON THE WESTERLY RIGHT OF WAY LINE OF HENDRICKS AVENUE (A 60 FOOT RIGHT OF WAY AS NOW ESTABLISHED), ALSO BEING A POINT ON THE SOUTH LINE OF A 20 FOOT ALLEY, SAID HENDRICKS SUBDIVISION OF HOMESTEAD TRACT SOUTH JACKSONVILLE; THENCE NORTH 89°46'14" WEST, ALONG SAID SOUTH LINE, A DISTANCE OF 127.23 FEET TO THE POINT OF BEGINNING; THENCE NORTH 89°46'14" WEST, CONTINUE ALONG SAID SOUTH LINE, A DISTANCE OF 17.90 FEET; THENCE NORTH 00°12'03" EAST, A DISTANCE OF 20.00 FEET; THENCE SOUTH 89°46'14" EAST, A DISTANCE OF 17.99 FEET TO THE NORTHERLY PROLONGATION OF THE EAST LINE OF THE WEST 18 FEET OF LOT 6, SAID HENDRICKS SUBDIVISION OF HOMESTEAD TRACT SOUTH JACKSONVILLE; THENCE SOUTH 00°27'28" WEST, ALONG SAID PROLONGATION AND ALONG SAID WEST LINE, A DISTANCE OF 20.00 FEET TO THE POINT OF BEGINNING.

API

DESCRI

W TY F. . R.

DPO/SURILY BRANC

Date

011

R.ES

UFFICE

S THO

CONTAINING 359 SQUARE FEET (0.01 ACRES), MORE OR LESS.

GENERAL NOTES:

- 1. BEARINGS SHOWN HEREON ARE BASED ON NORTH AMERICAN DATUM 1983/90 - STATE PLANE COORDINATES - FLORIDA EAST ZONE - U.S. FEET 2011 ADJUSTMENT AND ARE REFERENCED TO THE WESTERLY RIGHT OF WAY LINE OF HENDRICKS AVENUE, BEING SOUTH 00*15'26" WEST.
- 2. THIS IS NOT A BOUNDARY SURVEY.
- 3. THE PURPOSE OF THIS SKETCH IS TO DEPICT A PROPOSED AREAS AS SPECIFIED BY THE CLIENT.
- 4. ALL LOT AND RIGHT OF WAY INFORMATION DEPICTED HEREON IS BASED ON PROPOSED FUTURE DEVELOPMENT
- 5. IMPROVEMENTS, IF ANY, ARE NOT SHOWN.

	LEGEND
ORB	OFFICIAL RECORD BOOK
LLC	LIMITED LIABILITY COMPANY
INC	INCORPORATION
#	NUMBER
(BR)	BEARING REFERENCE
P.O.C.	POINT OF COMMENCEMENT
P.O.B.	POINT OF BEGINNING
SQ. FT.	SQUARE FEET
NO.	NUMBER

L	SQ. FT. SQUARE FEET NO. NUMBER		M	סד עונוס אות סיר דע איז	IGAUL RAISED
JOB No. 22-058	REVISION:	DATE: BI	SURVEYING	AND MAPPING	T LLC
FILE No. A-483				FAUTHORIZATION No. LB	
PARTY CHIEF: N/A F.B. N/A				2426 PHILIPS HIGHWAY	
DRAWN BY: D. TRABA CHECKED BY: J. THOMAS				JACKSONVILLE, FLORIL	
SURVEY DATE 02/28/2023				(904) 886-0071	
CAD FILE: P:\22 SAM\22-058 1022(AND HOME STREET (WESTERN F	07 0987 1044 HENDRICKS AVE FOR DMH&E PORTION ALLEY) S&D.dwg	DWG122-058 HENDRIC	KS WWW.SAM.biz	(904) 886-7174 FAX _	SHEET 1 OF 3

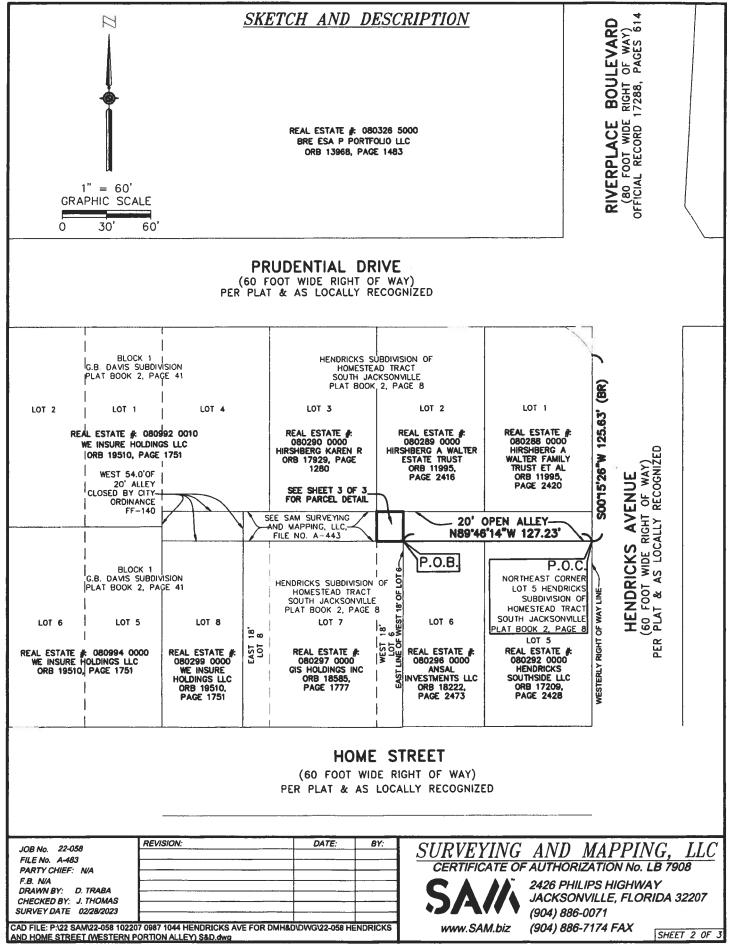


Exhibit 1

Page 8 of 9

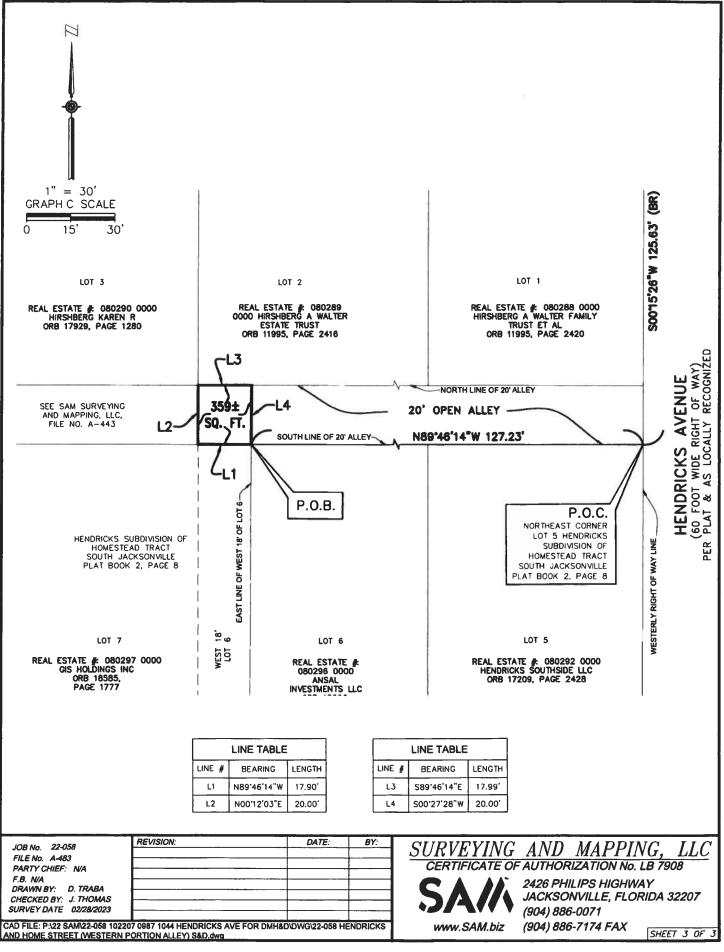


Exhibit 1

Page 9 of 9

HOLD HARMLESS COVENANT

This **Hold Harmless Covenant** is hereby granted this _____day of ______, 2024, by Karen Hirshberg, whose address is **1994 River Rd.**, Jacksonville, Florida 32207 ("Grantor") in favor of the **CITY OF JACKSONVILLE**, a consolidated political subdivision and municipal corporation existing under the laws of the State of Florida, whose mailing address is 117 West Duval Street, Jacksonville, Florida 32202 ("City").

IN CONSIDERATION for the closure and/or abandonment of City right-of-way or easement areas pursuant to CITY ORDINANCE 2024-____, a copy of which is attached hereto and incorporated by reference (the "Ordinance"), located near **RE#** 080290-0000 in Council District 5 and established in the Hendricks Subdivision of Homestead Tract South Jacksonville Plat and recorded in the Official Public Records of Duval County, Florida at **Plat Book 2 Page 8**.

Grantor, its successors and assigns, holds harmless, indemnifies, and will defend CITY OF JACKSONVILLE, its members, officials, officers, employees, and agents against any claim, action, loss, damage, injury, liability, cost and expense of whatever kind or nature (including, but not by way of limitation, attorney fees and court costs) arising out of injury (whether mental or corporeal) to persons, including death, or damage to property, arising out of or incidental to the use of the abandoned right-of-way or easement areas, more particularly described in Exhibit "A", attached hereto and incorporated herein by reference (the "Property"); including, but not limited to such injuries or damages resulting from flooding or erosion. This Hold Harmless Covenant shall run with the real property described in Exhibit "A". The adjacent property owner(s) who acquire the Property as a result of the abandonment shall be responsible for maintaining the Property.

Furthermore, the Property shall remain totally unobstructed by any permanent improvements that may impede the use by the City or JEA of their reserved easement rights, if any, under the provisions of the reserved easement and/or the Ordinance. In the event that such easement rights are reserved by City or JEA: (a) the construction of driveways and the installation of fences, hedges, and landscaping is permissible but subject to removal or damage by the City or JEA at the expense of the Grantor, its successors and assigns, for any repairs to or replacement of the improvements; and (b) Grantor, its successors and assigns, shall indemnify, defend, and hold City and JEA harmless from, any and all loss, damage, action, claim, suit, judgment, cost, or expense for injury to persons (including death) or damage to property and improvements (including destruction), in any manner resulting from or arising out of the installation, replacement, maintenance or failure to maintain, or removal of any improvements placed within the easement area by Grantor, its successors or assigns, and the City's or JEA's exercise of their rights in the reserved easement.

Signed and Sealed in Our Presence:	GRANTOR:
(Sign)	By:
(Print)	Name: Title:
(Sign)	
(Print)	
STATE OF FLORIDA COUNTY OF DUVAL	
	means of \Box physical presence or \Box online notarization, this day of
{NOTARY SEAL}	[Signature of Notary Public-State of Florida] [Name of Notary Typed, Printed, or Stamped]
Personally Known OR Produced Identification Type of Identification Produced	

LEGAL DESCRIPTION

December 20, 2023

A PORTION OF A 20 FOOT ALLEY, HENDRICKS SUBDIVISION OF HOMESTEAD TRACT SOUTH JACKSONVILLE, AS RECORDED IN PLAT BOOK 2, PAGE 8 OF THE PUBLIC RECORDS OF DUVAL COUNTY, FLORIDA; ALSO LYING IN SECTION 44, TOWNSHIP 2 SOUTH, RANGE 26 EAST, SAID DUVAL COUNTY, FLORIDA; BEING MORE PARTICULARLY DESCRIBED AS FOLLOWS:

COMMENCING AT THE NORTHEAST CORNER OF LOT 5, HENDRICKS SUBDIVISION OF HOMESTEAD TRACT SOUTH JACKSONVILLE, AS RECORDED IN PLAT BOOK 2, PAGE 8 OF THE PUBLIC RECORDS OF DUVAL COUNTY, FLORIDA, SAID POINT ALSO LYING ON THE WESTERLY RIGHT OF WAY LINE OF HENDRICKS AVENUE (A 60 FOOT RIGHT OF WAY AS NOW ESTABLISHED), ALSO BEING A POINT ON THE SOUTH LINE OF A 20 FOOT ALLEY, SAID HENDRICKS SUBDIVISION OF HOMESTEAD TRACT SOUTH JACKSONVILLE; THENCE NORTH 89°46'14" WEST, ALONG SAID SOUTH LINE, A DISTANCE OF 145.13 FEET TO THE **POINT OF BEGINNING**; THENCE NORTH 89°46'14" WEST, CONTINUE ALONG SAID SOUTH LINE, A DISTANCE OF 90.70 FEET TO THE NORTHERLY PROLONGATION OF THE WEST LINE OF THE EAST 18 FEET OF LOT 8, SAID HENDRICKS SUBDIVISION OF HOMESTEAD TRACT SOUTH JACKSONVILLE; THENCE NORTH 89°46'14" EAST, ALONG SAID PROLONGATION AND ALONG SAID WEST LINE, A DISTANCE OF 90.65 FEET; THENCE SOUTH 00°12'03" WEST, A DISTANCE OF 20.00 FEET TO THE NORTH LINE OF SAID 20 FOOT ALLEY; THENCE SOUTH 89°46'14" EAST, ALONG SAID NORTH LINE, A DISTANCE OF 90.65 FEET; THENCE SOUTH 00°12'03" WEST, A DISTANCE OF 20.00 FEET TO THE NORTH LINE OF SAID 20 FOOT ALLEY; THENCE SOUTH 89°46'14" EAST, ALONG SAID NORTH LINE, A DISTANCE OF 90.65 FEET; THENCE SOUTH 00°12'03" WEST, A DISTANCE OF 20.00 FEET TO THE NORTH LINE OF SAID 20 FOOT ALLEY; THENCE SOUTH 89°46'14" EAST, ALONG SAID NORTH LINE, A DISTANCE OF 90.65 FEET; THENCE SOUTH 00°12'03" WEST, A DISTANCE OF 20.00 FEET TO THE NORTH LINE OF SAID 20 FOOT ALLEY; THENCE SOUTH 89°46'14" EAST, ALONG SAID NORTH LINE, A DISTANCE OF 90.65 FEET; THENCE SOUTH 00°12'03" WEST, A DISTANCE OF 20.00 FEET TO THE NORTH LINE OF SAID 20 FOOT ALLEY; THENCE SOUTH 89°46'14" EAST, ALONG SAID NORTH LINE, A DISTANCE OF 90.65 FEET; THENCE SOUTH 00°12'03" WEST, A DISTANCE OF 20.00 FEET TO THE POINT OF BEGINNING.

TOGETHER WITH:

COMMENCING AT THE NORTHEAST CORNER OF LOT 5, HENDRICKS SUBDIVISION OF HOMESTEAD TRACT SOUTH JACKSONVILLE, AS RECORDED IN PLAT BOOK 2, PAGE 8 OF THE PUBLIC RECORDS OF DUVAL COUNTY, FLORIDA, SAID POINT ALSO LYING ON THE WESTERLY RIGHT OF WAY LINE OF HENDRICKS AVENUE (A 60 FOOT RIGHT OF WAY AS NOW ESTABLISHED), ALSO BEING A POINT ON THE SOUTH LINE OF A 20 FOOT ALLEY, SAID HENDRICKS SUBDIVISION OF HOMESTEAD TRACT SOUTH JACKSONVILLE; THENCE NORTH 89°46'14" WEST, ALONG SAID SOUTH LINE, A DISTANCE OF 127.23 FEET TO THE **POINT OF BEGINNING**; THENCE NORTH 89°46'14" WEST, CONTINUE ALONG SAID SOUTH LINE, A DISTANCE OF 17.90 FEET; THENCE NORTH 00°12'03" EAST, A DISTANCE OF 20.00 FEET; THENCE SOUTH 89°46'14" EAST, A DISTANCE OF 17.99 FEET TO THE NORTHERLY PROLONGATION OF THE EAST LINE OF THE WEST 18 FEET OF LOT 6, SAID HENDRICKS SUBDIVISION OF HOMESTEAD TRACT SOUTH JACKSONVILLE; THENCE SOUTH B9°46'14" EAST, A DISTANCE OF 17.99 FEET TO THE NORTHERLY PROLONGATION OF THE EAST LINE OF THE WEST 18 FEET OF LOT 6, SAID HENDRICKS SUBDIVISION OF HOMESTEAD TRACT SOUTH JACKSONVILLE; THENCE SOUTH 00°27'28" WEST, ALONG SAID PROLONGATION AND ALONG SAID WEST LINE, A DISTANCE OF 20.00 FEET TO THE **POINT OF BEGINNING**.

CONTAINING 2,172 SQUARE FEET (0.05 ACRES), MORE OR LESS.

API DESCRI ES R UFFICA JPO/SUNILY BRANCH

Exhibit 2 Page 2 of 16

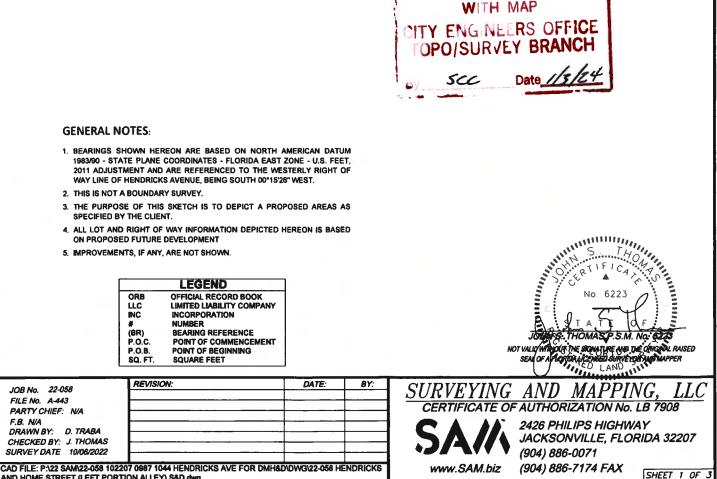
SKETCH AND DESCRIPTION OF

A PORTION OF A 20 FOOT ALLEY, HENDRICKS SUBDIVISION OF HOMESTEAD TRACT SOUTH JACKSONVILLE, AS RECORDED IN PLAT BOOK 2, PAGE 8 OF THE PUBLIC RECORDS OF DUVAL COUNTY, FLORIDA; ALSO LYING IN SECTION 44, TOWNSHIP 2 SOUTH, RANGE 26 EAST, SAID DUVAL COUNTY, FLORIDA.

A PORTION OF A 20 FOOT ALLEY, HENDRICKS SUBDIVISION OF HOMESTEAD TRACT SOUTH JACKSONVILLE, AS RECORDED IN PLAT BOOK 2, PAGE 8 OF THE PUBLIC RECORDS OF DUVAL COUNTY, FLORIDA; ALSO LYING IN SECTION 44, TOWNSHIP 2 SOUTH, RANGE 26 EAST, SAID DUVAL COUNTY, FLORIDA; BEING MORE PARTICULARLY DESCRIBED AS FOLLOWS:

COMMENCING AT THE NORTHEAST CORNER OF LOT 5. HENDRICKS SUBDIVISION OF HOMESTEAD TRACT SOUTH JACKSONVILLE, AS RECORDED IN PLAT BOOK 2, PAGE 8 OF THE PUBLIC RECORDS OF DUVAL COUNTY, FLORIDA. SAID POINT ALSO LYING ON THE WESTERLY RIGHT OF WAY LINE OF HENDRICKS AVENUE (A 60 FOOT RIGHT OF WAY AS NOW ESTABLISHED), ALSO BEING A POINT ON THE SOUTH LINE OF A 20 FOOT ALLEY, SAID HENDRICKS SUBDIVISION OF HOMESTEAD TRACT SOUTH JACKSONVILLE; THENCE NORTH 89°46'14" WEST, ALONG SAID SOUTH LINE, A DISTANCE OF 145.13 FEET TO THE POINT OF BEGINNING; THENCE NORTH 89°46'14" WEST, CONTINUE ALONG SAID SOUTH LINE, A DISTANCE OF 90.70 FEET TO THE NORTHERLY PROLONGATION OF THE WEST LINE OF THE EAST 18 FEET OF LOT 8, SAID HENDRICKS SUBDIVISION OF HOMESTEAD TRACT SOUTH JACKSONVILLE; THENCE NORTH 00°20'33" EAST, ALONG SAID PROLONGATION AND ALONG SAID WEST LINE, A DISTANCE OF 20.00 FEET TO THE NORTH LINE OF SAID 20 FOOT ALLEY; THENCE SOUTH 89°46'14" EAST. ALONG SAID NORTH LINE. A DISTANCE OF 90.65 FEET: THENCE SOUTH 00°12'03" WEST. A DISTANCE OF 20.00 FEET TO THE POINT OF BEGINNING.

CONTAINING 1813 SQUARE FEET (0.04 ACRES), MORE OR LESS.



API

DESCRIPTION AGREES

ND HOME STREET (LEFT PORTION ALLEY) S&D.dwg

D. TRABA

JOB No. 22-058

FILE No. A-443

DRAWN BY:

PARTY CHIEF: NA F.B. N/A

CHECKED BY: J. THOMAS SURVEY DATE 10/06/2022

> Exhibit 2 Page 3 of 16

ED

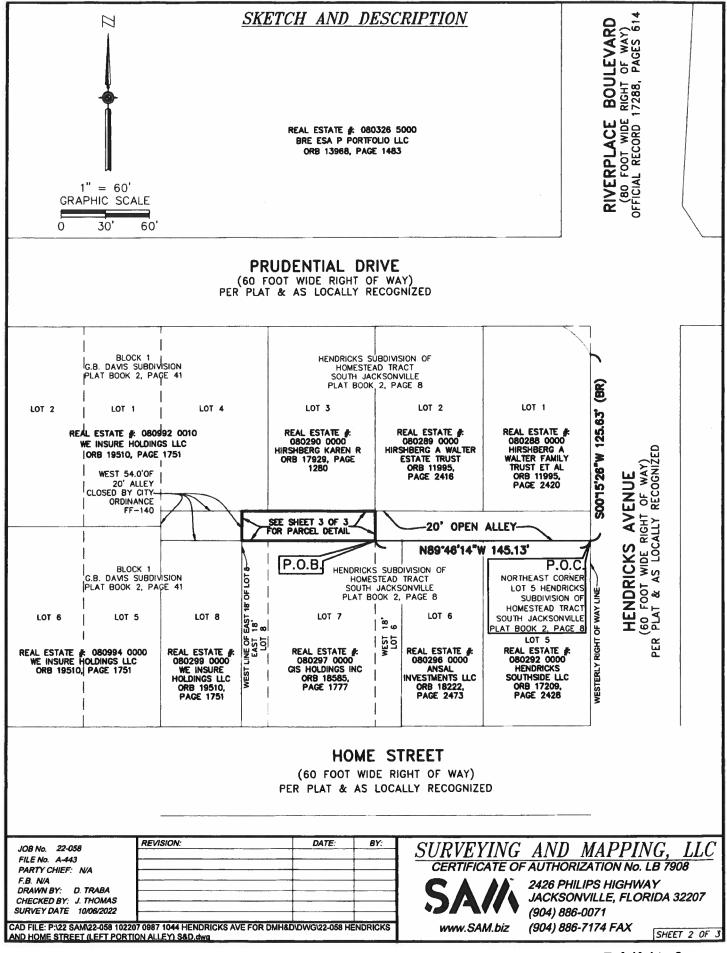


Exhibit 2 Page 4 of 16

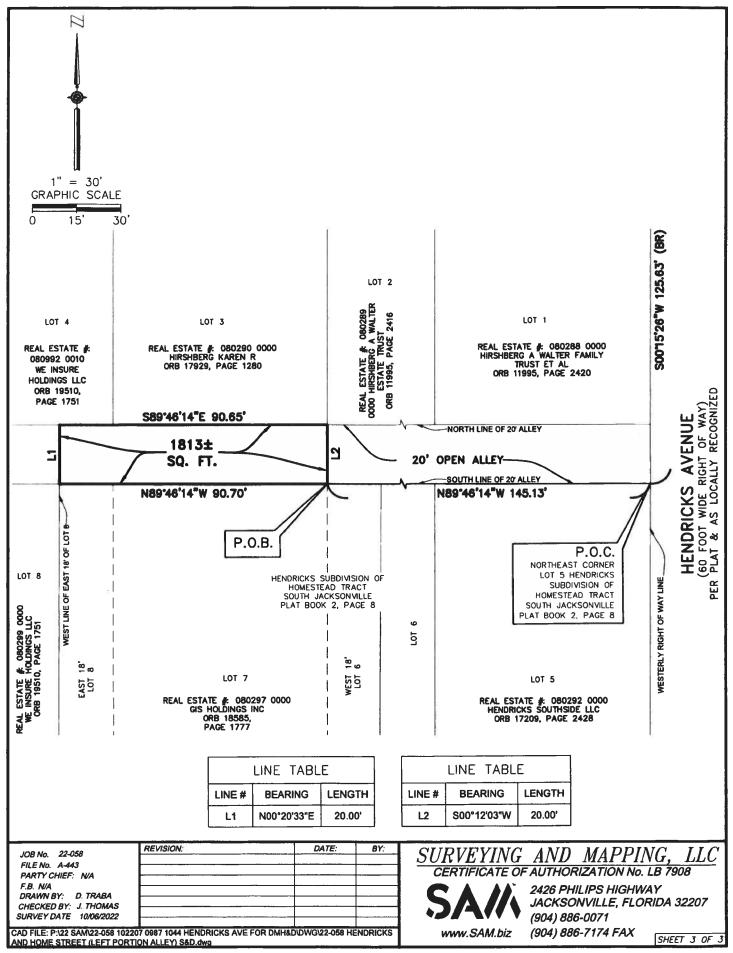


Exhibit 2 Page 5 of 16

SKETCH AND DESCRIPTION OF

A PORTION OF A 20 FOOT ALLEY, HENDRICKS SUBDIVISION OF HOMESTEAD TRACT SOUTH JACKSONVILLE, AS RECORDED IN PLAT BOOK 2, PAGE 8 OF THE PUBLIC RECORDS OF DUVAL COUNTY, FLORIDA; ALSO LYING IN SECTION 44, TOWNSHIP 2 SOUTH, RANGE 26 EAST, SAID DUVAL COUNTY, FLORIDA.

A PORTION OF A 20 FOOT ALLEY, HENDRICKS SUBDIVISION OF HOMESTEAD TRACT SOUTH JACKSONVILLE, AS RECORDED IN PLAT BOOK 2, PAGE 8 OF THE PUBLIC RECORDS OF DUVAL COUNTY, FLORIDA; ALSO LYING IN SECTION 44, TOWNSHIP 2 SOUTH, RANGE 26 EAST, SAID DUVAL COUNTY, FLORIDA; BEING MORE PARTICULARLY DESCRIBED AS FOLLOWS:

COMMENCING AT THE NORTHEAST CORNER OF LOT 5, HENDRICKS SUBDIVISION OF HOMESTEAD TRACT SOUTH JACKSONVILLE, AS RECORDED IN PLAT BOOK 2, PAGE 8 OF THE PUBLIC RECORDS OF DUVAL COUNTY, FLORIDA, SAID POINT ALSO LYING ON THE WESTERLY RIGHT OF WAY LINE OF HENDRICKS AVENUE (A 60 FOOT RIGHT OF WAY AS NOW ESTABLISHED), ALSO BEING A POINT ON THE SOUTH LINE OF A 20 FOOT ALLEY, SAID HENDRICKS SUBDIVISION OF HOMESTEAD TRACT SOUTH JACKSONVILLE; THENCE NORTH 89°46'14" WEST, ALONG SAID SOUTH LINE, A DISTANCE OF 127.23 FEET TO THE **POINT OF BEGINNING**; THENCE NORTH 89°46'14" WEST, CONTINUE ALONG SAID SOUTH LINE, A DISTANCE OF 17.90 FEET; THENCE NORTH 00°12'03" EAST, A DISTANCE OF 20.00 FEET; THENCE SOUTH 89°46'14" EAST, A DISTANCE OF 17.99 FEET TO THE NORTHERLY PROLONGATION OF THE EAST LINE OF THE WEST 18 FEET OF LOT 6, SAID HENDRICKS SUBDIVISION OF HOMESTEAD TRACT SOUTH JACKSONVILLE; THENCE SOUTH JO°27'28" WEST, ALONG SAID PROLONGATION AND ALONG SAID WEST LINE, A DISTANCE OF 20.00 FEET TO THE **POINT OF** HOMESTEAD TRACT SOUTH JACKSONVILLE; THENCE SOUTH 00°27'28" WEST, ALONG SAID PROLONGATION AND ALONG SAID WEST LINE, A DISTANCE OF 20.00 FEET TO THE **POINT OF** BEGINNING.

CONTAINING 359 SQUARE FEET (0.01 ACRES), MORE OR LESS.

GENERAL NOTES:

- 1. BEARINGS SHOWN HEREON ARE BASED ON NORTH AMERICAN DATUM 1983/90 - STATE PLANE COORDINATES - FLORIDA EAST ZONE - U.S. FEET, 2011 ADJUSTMENT AND ARE REFERENCED TO THE WESTERLY RIGHT OF WAY LINE OF HENDRICKS AVENUE, BEING SOUTH 00*1525" WEST.
- 2. THIS IS NOT A BOUNDARY SURVEY.
- 3. THE PURPOSE OF THIS SKETCH IS TO DEPICT A PROPOSED AREAS AS SPECIFIED BY THE CLIENT.
- 4. ALL LOT AND RIGHT OF WAY INFORMATION DEPICTED HEREON IS BASED ON PROPOSED FUTURE DEVELOPMENT
- 5. IMPROVEMENTS, IF ANY, ARE NOT SHOWN.

	LEGEND
ORB	OFFICIAL RECORD BOOK
LLC	LIMITED LIABILITY COMPANY
INC	INCORPORATION
#	NUMBER
(BR)	BEARING REFERENCE
P.O.C.	POINT OF COMMENCEMENT
P.O.B.	POINT OF BEGINNING
SQ. FT.	SQUARE FEET
NO.	NUMBER

JOB No. 22-058 FILE No. A-483 PARTY CHIEF: N/A F.B. N/A DRAWN BY: D. TRABA CHECKED BY: J. THOMAS SURVEY DATE 0228/2023	REVISION:	DATE:	BY:	SURVEYING
				CERTIFICATE C
				SA//
CAD FILE: P:\22 SAM22-058 1022	207 0987 1044 HENDRICKS AVE	FOR DMH&D\DWG\22-058 HE	INDRICKS	www.SAM.biz

AND HOME STREET (WESTERN PORTION ALLEY) S&D.dwg



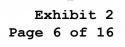


2426 PHILIPS HIGHWAY

(904) 886-0071

(904) 886-7174 FAX

JACKSONVILLE, FLORIDA 32207



SHEET 1 OF 3

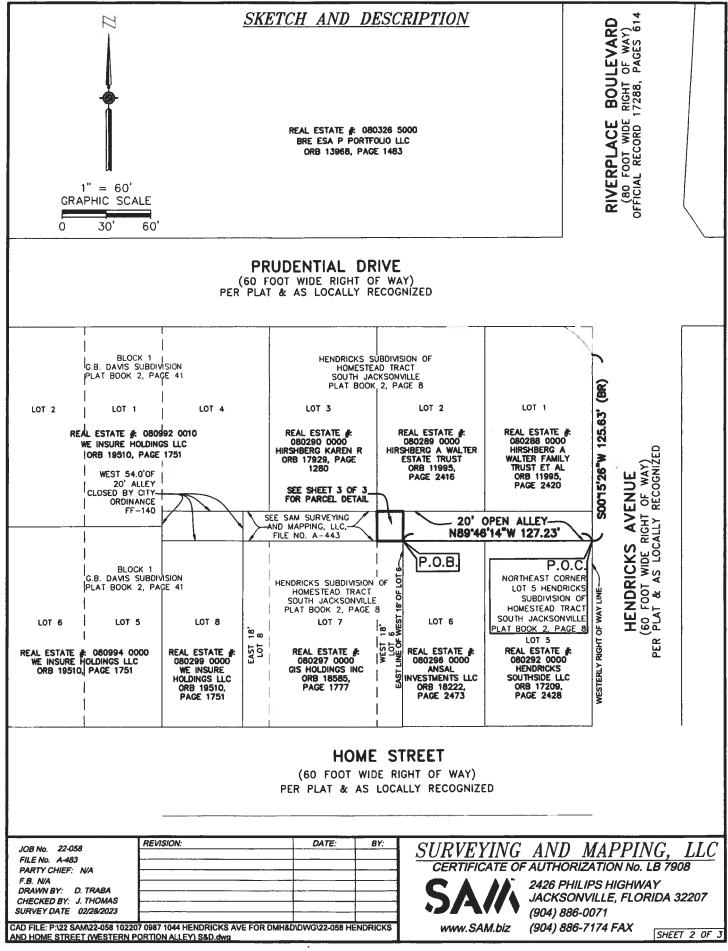


Exhibit 2 Page 7 of 16

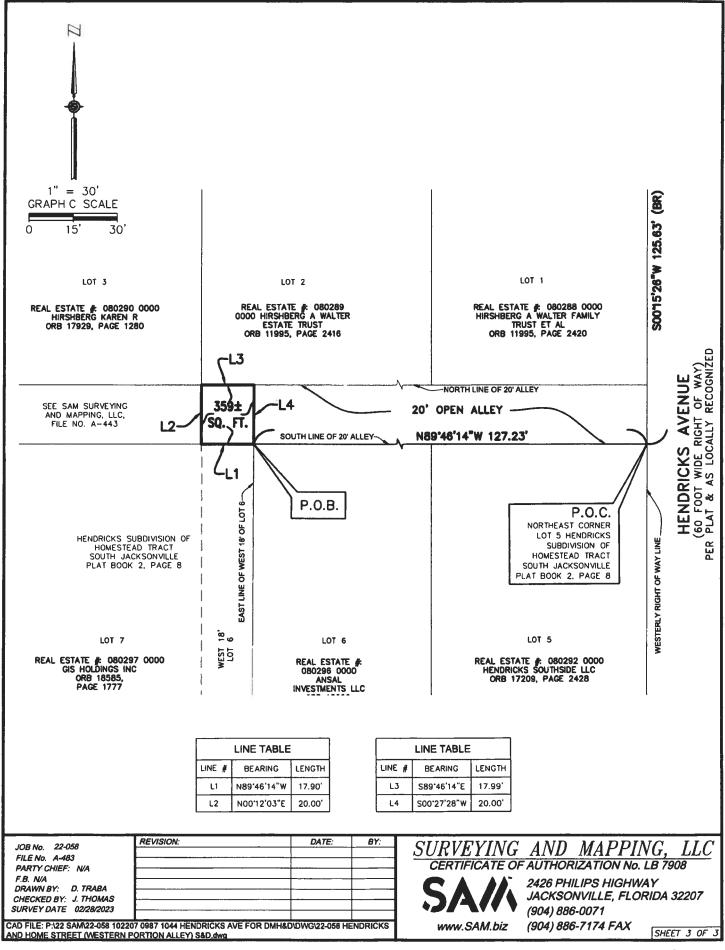


Exhibit 2 Page 8 of 16

HOLD HARMLESS COVENANT

This Hold Harmless Covenant is hereby granted this _____ day of _____, 2024, by G.I.S. Holdings Inc., whose address is 570 Jacksonville Dr., Jacksonville Beach, Florida 32250 ("Grantor") in favor of the CITY OF JACKSONVILLE, a consolidated political subdivision and municipal corporation existing under the laws of the State of Florida, whose mailing address is 117 West Duval Street, Jacksonville, Florida 32202 ("City").

IN CONSIDERATION for the closure and/or abandonment of City right-of-way or easement areas pursuant to CITY ORDINANCE 2024-____, a copy of which is attached hereto and incorporated by reference (the "Ordinance"), located near **RE#** 080297-0000 in Council District 5 and established in the Hendricks Subdivision of Homestead Tract South Jacksonville Plat and recorded in the Official Public Records of Duval County, Florida at **Plat Book 2 Page 8**.

Grantor, its successors and assigns, holds harmless, indemnifies, and will defend CITY OF JACKSONVILLE, its members, officials, officers, employees, and agents against any claim, action, loss, damage, injury, liability, cost and expense of whatever kind or nature (including, but not by way of limitation, attorney fees and court costs) arising out of injury (whether mental or corporeal) to persons, including death, or damage to property, arising out of or incidental to the use of the abandoned right-of-way or easement areas, more particularly described in **Exhibit** "A", attached hereto and incorporated herein by reference (the "Property"); including, but not limited to such injuries or damages resulting from flooding or erosion. This **Hold Harmless Covenant** shall run with the real property described in **Exhibit** "A". The adjacent property owner(s) who acquire the Property as a result of the abandonment shall be responsible for maintaining the Property.

Furthermore, the Property shall remain totally unobstructed by any permanent improvements that may impede the use by the City or JEA of their reserved easement rights, if any, under the provisions of the reserved easement and/or the Ordinance. In the event that such easement rights are reserved by City or JEA: (a) the construction of driveways and the installation of fences, hedges, and landscaping is permissible but subject to removal or damage by the City or JEA at the expense of the Grantor, its successors and assigns, for any repairs to or replacement of the improvements; and (b) Grantor, its successors and assigns, shall indemnify, defend, and hold City and JEA harmless from, any and all loss, damage, action, claim, suit, judgment, cost, or expense for injury to persons (including death) or damage to property and improvements (including destruction), in any manner resulting from or arising out of the installation, replacement, maintenance or failure to maintain, or removal of any improvements placed within the easement area by Grantor, its successors or assigns, and the City's or JEA's exercise of their rights in the reserved easement.

Signed and Sealed in Our Presence:	GRANTOR:	
(Sign)	By:	
(Print)	Name: Title:	
(Sign)		
(Print)		
STATE OF FLORIDA COUNTY OF DUVAL		
	means of □ physical presence or □ online notarization, this day	of
{NOTARY SEAL}		
	[Signature of Notary Public-State of Florida] [Name of Notary Typed, Printed, or Stamped]	
Personally Known OR Produced Identification Type of Identification Produced		

EXHIBIT "A"

LEGAL DESCRIPTION

December 20, 2023

A PORTION OF A 20 FOOT ALLEY, HENDRICKS SUBDIVISION OF HOMESTEAD TRACT SOUTH JACKSONVILLE, AS RECORDED IN PLAT BOOK 2, PAGE 8 OF THE PUBLIC RECORDS OF DUVAL COUNTY, FLORIDA; ALSO LYING IN SECTION 44, TOWNSHIP 2 SOUTH, RANGE 26 EAST, SAID DUVAL COUNTY, FLORIDA; BEING MORE PARTICULARLY DESCRIBED AS FOLLOWS:

COMMENCING AT THE NORTHEAST CORNER OF LOT 5, HENDRICKS SUBDIVISION OF HOMESTEAD TRACT SOUTH JACKSONVILLE, AS RECORDED IN PLAT BOOK 2, PAGE 8 OF THE PUBLIC RECORDS OF DUVAL COUNTY, FLORIDA, SAID POINT ALSO LYING ON THE WESTERLY RIGHT OF WAY LINE OF HENDRICKS AVENUE (A 60 FOOT RIGHT OF WAY AS NOW ESTABLISHED), ALSO BEING A POINT ON THE SOUTH LINE OF A 20 FOOT ALLEY, SAID HENDRICKS SUBDIVISION OF HOMESTEAD TRACT SOUTH JACKSONVILLE; THENCE NORTH 89°46'14" WEST, ALONG SAID SOUTH LINE, A DISTANCE OF 145.13 FEET TO THE **POINT OF BEGINNING**; THENCE NORTH 89°46'14" WEST, CONTINUE ALONG SAID SOUTH LINE, A DISTANCE OF 90.70 FEET TO THE NORTHERLY PROLONGATION OF THE WEST LINE OF THE EAST 18 FEET OF LOT 8, SAID HENDRICKS SUBDIVISION OF HOMESTEAD TRACT SOUTH JACKSONVILLE; THENCE SOUTH 89°46'14" WEST, CONTINUE, THENCE NORTH 00°20'33" EAST, ALONG SAID PROLONGATION AND ALONG SAID WEST LINE, A DISTANCE OF 90.65 FEET; THENCE SOUTH 00°12'03" WEST, A DISTANCE OF 20.00 FEET TO THE NORTH LINE OF SAID 20 FOOT ALLEY; THENCE SOUTH 89°46'14" EAST, ALONG SAID NORTH LINE, A DISTANCE OF 90.65 FEET; THENCE SOUTH 00°12'03" WEST, A DISTANCE OF 20.00 FEET TO THE POINT OF BEGINNING.

TOGETHER WITH:

COMMENCING AT THE NORTHEAST CORNER OF LOT 5, HENDRICKS SUBDIVISION OF HOMESTEAD TRACT SOUTH JACKSONVILLE, AS RECORDED IN PLAT BOOK 2, PAGE 8 OF THE PUBLIC RECORDS OF DUVAL COUNTY, FLORIDA, SAID POINT ALSO LYING ON THE WESTERLY RIGHT OF WAY LINE OF HENDRICKS AVENUE (A 60 FOOT RIGHT OF WAY AS NOW ESTABLISHED), ALSO BEING A POINT ON THE SOUTH LINE OF A 20 FOOT ALLEY, SAID HENDRICKS SUBDIVISION OF HOMESTEAD TRACT SOUTH JACKSONVILLE; THENCE NORTH 89°46'14" WEST, ALONG SAID SOUTH LINE, A DISTANCE OF 127.23 FEET TO THE **POINT OF BEGINNING**; THENCE NORTH 89°46'14" WEST, CONTINUE ALONG SAID SOUTH LINE, A DISTANCE OF 17.90 FEET; THENCE NORTH 00°12'03" EAST, A DISTANCE OF 20.00 FEET; THENCE SOUTH 89°46'14" EAST, A DISTANCE OF 17.99 FEET TO THE NORTHERLY PROLONGATION OF THE EAST LINE OF THE WEST 18 FEET OF LOT 6, SAID HENDRICKS SUBDIVISION OF HOMESTEAD TRACT SOUTH JACKSONVILLE; THENCE SOUTH ADDRICKS SUBDIVISION OF HOMESTEAD TRACT SOUTH JACKSONVILLE; THENCE NORTH 00°12'03" EAST, A DISTANCE OF 17.99 FEET TO THE NORTHERLY PROLONGATION OF THE EAST LINE OF THE WEST 18 FEET OF LOT 6, SAID HENDRICKS SUBDIVISION OF HOMESTEAD TRACT SOUTH JACKSONVILLE; THENCE SOUTH 00°27'28" WEST, ALONG SAID PROLONGATION AND ALONG SAID WEST LINE, A DISTANCE OF 20.00 FEET TO THE **POINT OF BEGINNING**.

CONTAINING 2,172 SQUARE FEET (0.05 ACRES), MORE OR LESS.

API DESCRI ES Y FI RIUFIC JPOISURILY BRANCH

Exhibit 2 Page 10 of 16

SKETCH AND DESCRIPTION OF

A PORTION OF A 20 FOOT ALLEY, HENDRICKS SUBDIVISION OF HOMESTEAD TRACT SOUTH JACKSONVILLE, AS RECORDED IN PLAT BOOK 2, PAGE 8 OF THE PUBLIC RECORDS OF DUVAL COUNTY, FLORIDA; ALSO LYING IN SECTION 44, TOWNSHIP 2 SOUTH, RANGE 26 EAST, SAID DUVAL COUNTY, FLORIDA.

A PORTION OF A 20 FOOT ALLEY, HENDRICKS SUBDIVISION OF HOMESTEAD TRACT SOUTH JACKSONVILLE, AS RECORDED IN PLAT BOOK 2, PAGE 8 OF THE PUBLIC RECORDS OF DUVAL COUNTY, FLORIDA; ALSO LYING IN SECTION 44, TOWNSHIP 2 SOUTH, RANGE 26 EAST, SAID DUVAL COUNTY, FLORIDA: BEING MORE PARTICULARLY DESCRIBED AS FOLLOWS:

COMMENCING AT THE NORTHEAST CORNER OF LOT 5, HENDRICKS SUBDIVISION OF HOMESTEAD TRACT SOUTH JACKSONVILLE, AS RECORDED IN PLAT BOOK 2, PAGE 8 OF THE PUBLIC RECORDS OF DUVAL COUNTY, FLORIDA, SAID POINT ALSO LYING ON THE WESTERLY RIGHT OF WAY LINE OF HENDRICKS AVENUE (A 60 FOOT RIGHT OF WAY AS NOW ESTABLISHED), ALSO BEING A POINT ON THE SOUTH LINE OF A 20 FOOT ALLEY, SAID HENDRICKS SUBDIVISION OF HOMESTEAD TRACT SOUTH JACKSONVILLE; THENCE NORTH 89"46'14" WEST, ALONG SAID SOUTH LINE, A DISTANCE OF 145.13 FEET TO THE POINT OF BEGINNING; THENCE NORTH 89*46'14" WEST, CONTINUE ALONG SAID SOUTH LINE, A DISTANCE OF 90.70 FEET TO THE NORTHERLY PROLONGATION OF THE WEST LINE OF THE EAST 18 FEET OF LOT 8, SAID HENDRICKS SUBDIVISION OF HOMESTEAD TRACT SOUTH JACKSONVILLE; THENCE NORTH 00°20'33" EAST, ALONG SAID PROLONGATION AND ALONG SAID WEST LINE, A DISTANCE OF 20.00 FEET TO THE NORTH LINE OF SAID 20 FOOT ALLEY; THENCE SOUTH 89*46'14" EAST, ALONG SAID NORTH LINE, A DISTANCE OF 90.65 FEET; THENCE SOUTH 00*12'03" WEST, A DISTANCE OF 20.00 FEET TO THE POINT OF BEGINNING.

....

A P P

ED

CONTAINING 1813 SQUARE FEET (0.04 ACRES), MORE OR LESS.

F.B. N/A

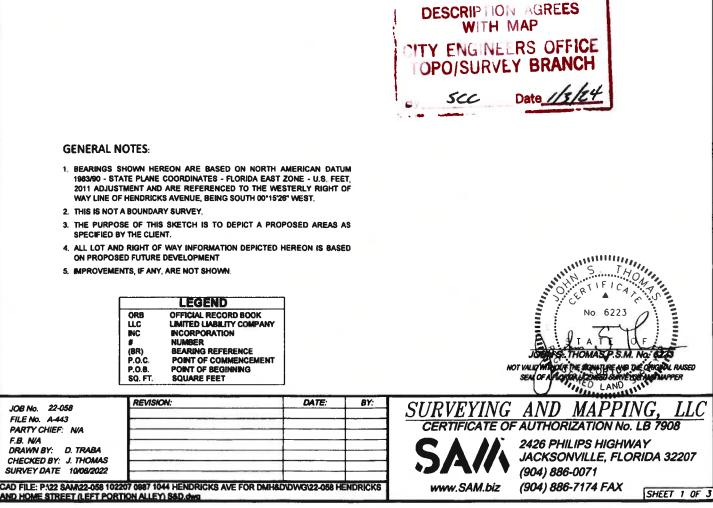


Exhibit 2 Page 11 of 16

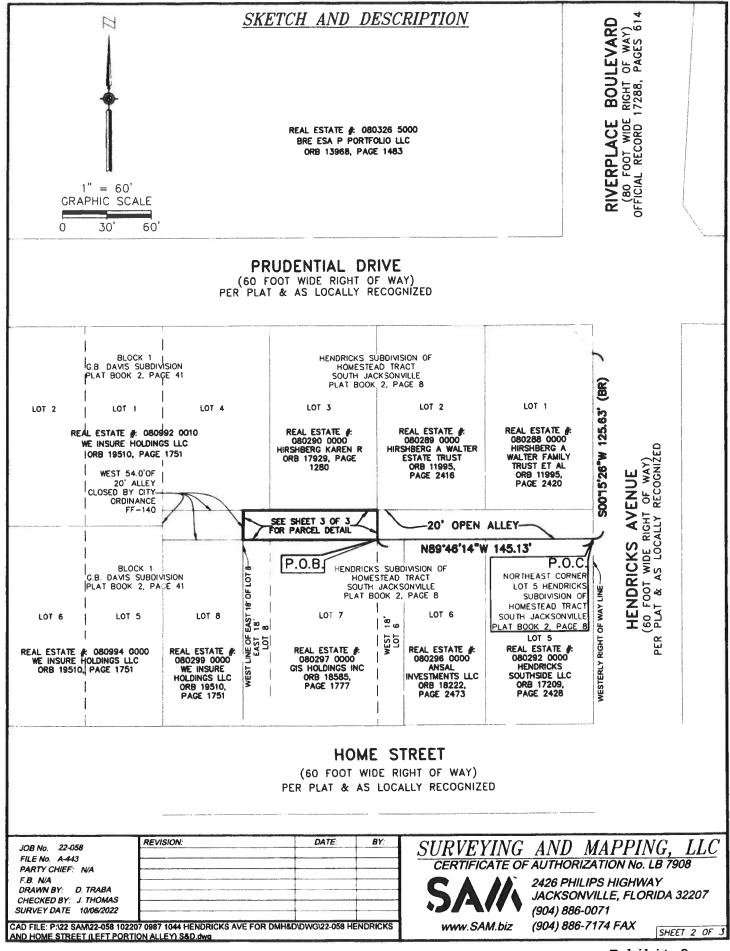


Exhibit 2 Page 12 of 16

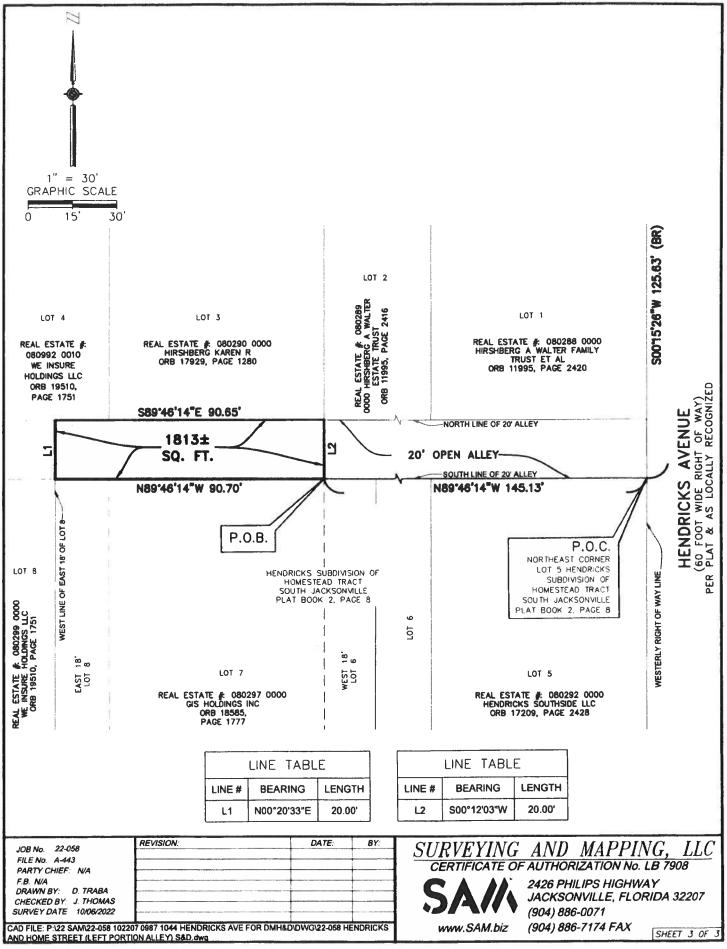


Exhibit 2 Page 13 of 16

<u>SKETCH AND DESCRIPTION OF</u> A PORTION OF A 20 FOOT ALLEY, HENDRICKS SUBDIVISION OF HOMESTEAD TRACT SOUTH JACKSONVILLE, AS RECORDED IN PLAT BOOK 2, PAGE 8 OF THE PUBLIC RECORDS OF DUVAL COUNTY, FLORIDA; ALSO LYING IN SECTION 44, TOWNSHIP 2 SOUTH, RANGE 26 EAST, SAID DUVAL COUNTY, FLORIDA.

A PORTION OF A 20 FOOT ALLEY, HENDRICKS SUBDIVISION OF HOMESTEAD TRACT SOUTH JACKSONVILLE, AS RECORDED IN PLAT BOOK 2, PAGE 8 OF THE PUBLIC RECORDS OF DUVAL COUNTY, FLORIDA; ALSO LYING IN SECTION 44, TOWNSHIP 2 SOUTH, RANGE 26 EAST, SAID DUVAL COUNTY, FLORIDA: BEING MORE PARTICULARLY DESCRIBED AS FOLLOWS:

COMMENCING AT THE NORTHEAST CORNER OF LOT 5. HENDRICKS SUBDIVISION OF HOMESTEAD TRACT SOUTH JACKSONVILLE, AS RECORDED IN PLAT BOOK 2, PAGE 8 OF THE PUBLIC RECORDS OF DUVAL COUNTY, FLORIDA, SAID POINT ALSO LYING ON THE WESTERLY RIGHT OF WAY LINE OF HENDRICKS AVENUE (A 60 FOOT RIGHT OF WAY AS NOW ESTABLISHED), ALSO BEING A POINT ON THE SOUTH LINE OF A 20 FOOT ALLEY, SAID HENDRICKS SUBDIVISION OF HOMESTEAD TRACT SOUTH JACKSONVILLE; THENCE NORTH 89*46'14" WEST, ALONG SAID SOUTH LINE, A DISTANCE OF 127.23 FEET TO THE POINT OF BEGINNING; THENCE NORTH 89"46"14" WEST, CONTINUE ALONG SAID SOUTH LINE, A DISTANCE OF 17.90 FEET; THENCE NORTH 00"12'03" EAST, A DISTANCE OF 20.00 FEET; THENCE SOUTH 89"46'14" EAST, A DISTANCE OF 17.99 FEET TO THE NORTHERLY PROLONGATION OF THE EAST LINE OF THE WEST 18 FEET OF LOT 6, SAID HENDRICKS SUBDIVISION OF HOMESTEAD TRACT SOUTH JACKSONVILLE; THENCE SOUTH 00"27'28" WEST, ALONG SAID PROLONGATION AND ALONG SAID WEST LINE, A DISTANCE OF 20.00 FEET TO THE POINT OF BEGINNING.

API

DESCRI

W

TY ENGINE RO OFFICE UPO/SURVEY BRANCE

Date

611

RES

CONTAINING 359 SQUARE FEET (0.01 ACRES), MORE OR LESS.

GENERAL NOTES:

- 1 BEARINGS SHOWN HEREON ARE BASED ON NORTH AMERICAN DATUM 1983/90 - STATE PLANE COORDINATES - FLORIDA EAST ZONE - U.S. FEET, 2011 ADJUSTMENT AND ARE REFERENCED TO THE WESTERLY RIGHT OF WAY LINE OF HENDRICKS AVENUE, BEING SOUTH 00*15'26" WEST.
- 2. THIS IS NOT A BOUNDARY SURVEY.
- 3 THE PURPOSE OF THIS SKETCH IS TO DEPICT A PROPOSED AREAS AS SPECIFIED BY THE CLIENT.
- 4. ALL LOT AND RIGHT OF WAY INFORMATION DEPICTED HEREON IS BASED ON PROPOSED FUTURE DEVELOPMENT
- 5. IMPROVEMENTS, IF ANY, ARE NOT SHOWN.

_	LEGEND
ORB	OFFICIAL RECORD BOOK
LLC	LIMITED LIABILITY COMPANY
INC	INCORPORATION
#	NUMBER
(BR)	BEARING REFERENCE
P.O.C	POINT OF COMMENCEMENT
P.O.B.	POINT OF BEGINNING
SQ. FT.	SQUARE FEET
NO.	NUMBER

	NO. NUMBER			NOT VALE WIT OUT THE SECURITY FE AND THE OWNER
JOB No. 22-058	REVISION:	DATE:	BY:	SURVEYING AND MAPPING. LLC
FILE No. A-483 PARTY CHIEF: N/A				CERTIFICATE OF AUTHORIZATION No. LB 7908
F.B. N/A DRAWN BY: D. TRABA CHECKED BY: J. THOMAS SURVEY DATE 02/28/2023	· · · · · · · · · · · · · · · · · · ·			SAM 2426 PHILIPS HIGHWAY JACKSONVILLE, FLORIDA 32207 (904) 886-0071
CAD FILE: P:\22 SAM22-058 10220 AND HOME STREET (WESTERN P	7 0987 1044 HENDRICKS AVE FOR DMH& ORTION ALLEY) S&D.dwg	DIDWG122-058 HE	NDRICKS	www.SAM.biz (904) 886-7174 FAX SHEET 1 OF 3

Exhibit 2 Page 14 of 16

AND THE PARTY OF T

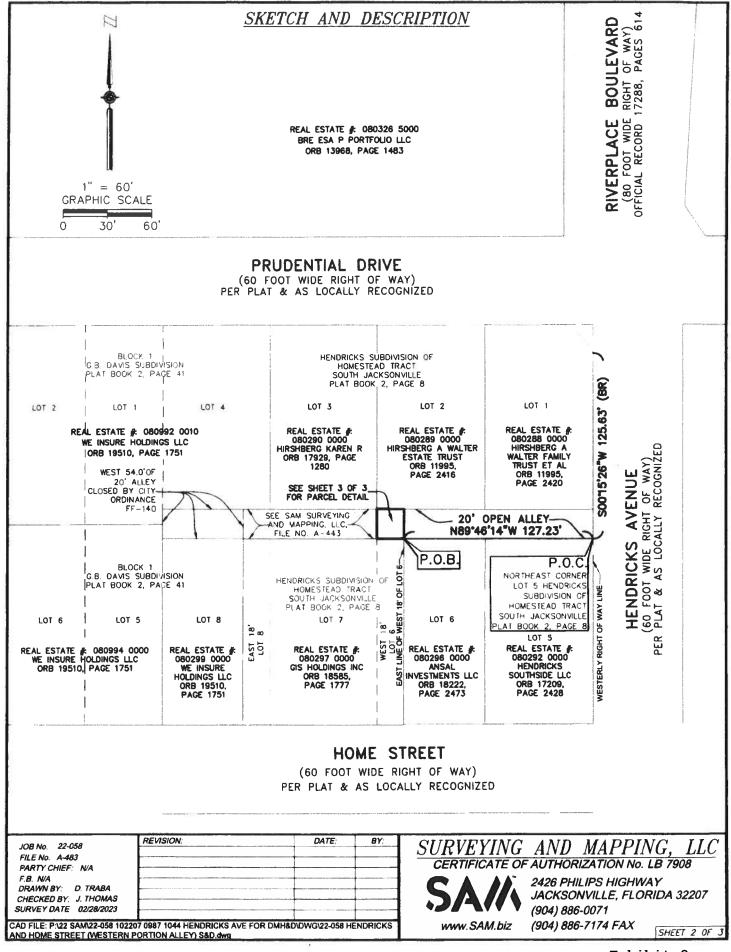


Exhibit 2 Page 15 of 16

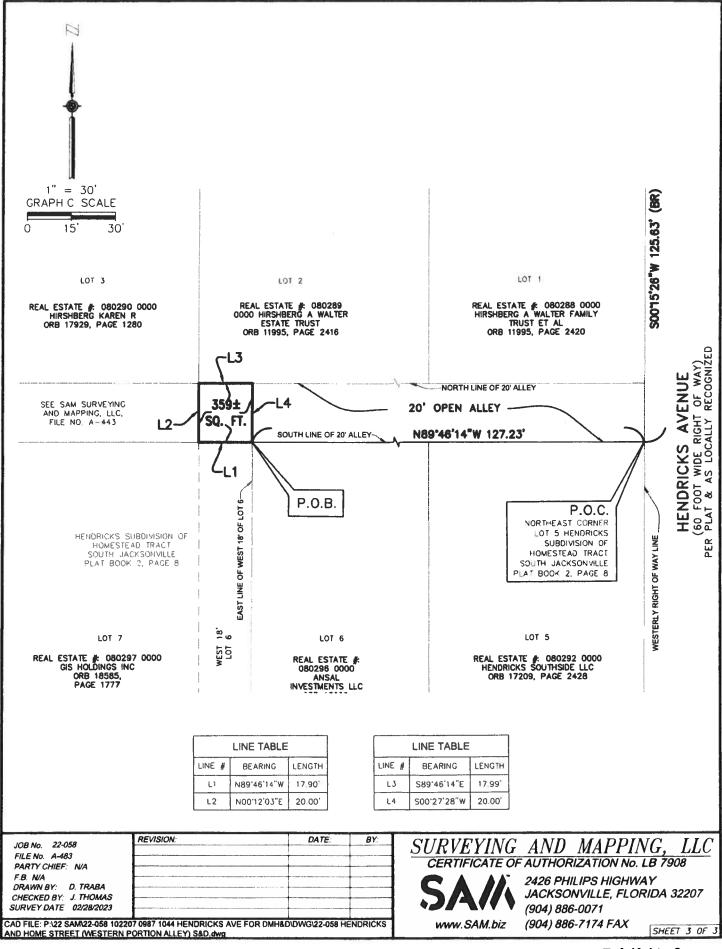


Exhibit 2 Page 16 of 16

LEGISLATIVE FACT SHEET

DATE:	02/07/24	Ļ	BT or RC No:	
			(Administration & City Co	uncil Bills)
SPONSOR:	Public Wo	rks/Real Esta	ate in Council member Joe Carlucc	ci's District 5
			(Department/Division/Agency/Council M	ember)
Contact for all inc	uiries and pre	sentations:	Renee H	unter
Provide Name:			Renee Hunter, Chief, Real Estate Div	ision
Conta	act Number: 90	04-255-8234		
Emai	il Address: <u>re</u>	neeh@coj.ne	<u>et</u>	
			essary? Provide; Who, What, When, Where, Ho Administration is responsible for all other legislat	
approve the closure a	and abandonment in of Homestead 1	t of an opened a Fract South Jac	al Estate Division to request the legislation and improved portion of an alley, as recorn ksonville, of the Current Public Records of	ded in Plat Book 2, Page 8,
adjacent parcels. Th	e applicants have	paid the \$2,09	Inc., have requested the closure to allow 1.00 closure application fee. No City, Sta- new rezoning bill succeeding).	
An all-utilities, facilitie	es, and access ea	sement will be i	reserved over the closure area in favor of	the City.
If additional informati	on or assistance i	is required, plea	se contact Renee Hunter at 255-8234 or	ReneeH@coj.net.
		<u>. </u>		
APPROPRIATIO		••••		as follows:
		-	d Subobject Numbers for each cat	egory listed below:
(Name of Fund as it v	will appear in title	of legislation)		
Name of Federal Fu	nding Source(s):	From:		Amount:
		To:		Amount:
Name of State Fundi	na Source(s):	From:		Amount:
		То:		Amount:
		From:		Amount:
Name of City of Jack	sonville Funding S			
		To:		Amount:
Name of In-Kind Con	itribution(s):	From:		Amount:
		To:		Amount:
		From:		Amount:
Name & Number of E	sond Account(s):	To:		Amount:

PLAIN LANGUAGE OF APPROPRIATION / FINANCIAL IMPACT / OTHER:

Explain: Where are the funds coming from, going to, how will the funds be used? Does the funding require a match? Is the funding for a specific time frame? Will there be an ongoing maintenance? ... and staffing obligation? Per Chapters 122 & 106 regarding funding of anticipated post-construction operation costs.

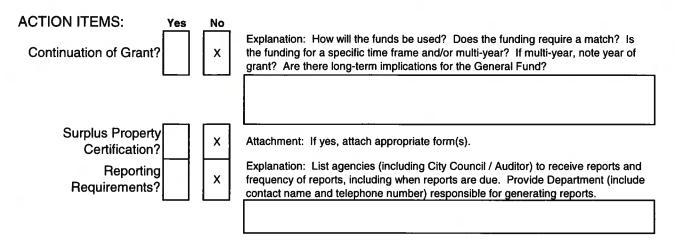
(Minimum of 350 words - Maximum of 1 page.)

The applicant has paid the \$2,091.00 closure application fee which has been deposited in the General Fund 00111.152001.349070.000000.0000000.00000.

ACTION ITEMS: Purpose / Check List. If "Yes" please provide detail by attaching justification, and code provisions for each.

ACTION ITEMS: Yes	No	
Emergency?	X	Justification of Emergency: It yes, explanation must include detailed nature of emergency.
Federal or State Mandate?	x	Explanation: If yes, explanation must include detailed nature of mandate including Statute or Provision.
Fiscal Year Carryover?	x	Note: If yes, note must include explanation of all-year subfund carryover language.
CIP Amendment? Contract / Agreement Approval? X	x	Attachment: If yes, attach appropriate CIP form(s). Include justification for mid-year amendment. Attachment & Explanation: If yes, attach the Contract / Agreement and name of Department (and contact name) that will provide oversight. Indicate if negotiations are on-going and with whom. Has OGC reviewed / drafted? OGC has approved the hold harmless covenant template.
Related RC/BT?	×	Attachment: If yes, attach appropriate RC/BT form(s). Code Reference: If yes, identify code section(s) in box below and provide detailed explanation (including impacts) within white paper. Council Rule 3.107 per OGC.
Code Exception?	X	Code Reference: If yes, identify code in box below and provide detailed explanation (including impacts) within white paper.
Related Enacted x Ordinances?		Code Reference: If yes, identify related code section(s) and ordinance reference number in the box below and provide detailed explanation and any changes necessary within white paper.
		Resubmission (due to settlement) of previously denied bill 2023-213.

ACTION ITEMS CONTINUED: Purpose / Check List. If "Yes" please provide detail by attaching justification, and code provisions for each.



BUSINESS IMPACT ESTIMATE

Pursuant to Section 166.041(4), F.S., the City is required to prepare a Business Impact Estimate for ordinances that are <u>NOT</u> exempt from this requirement. A list of ordinance exemptions are provided below. Please check all exemption boxes that apply to this ordinance. If an exemption is applicable, a Business Impact Estimate <u>IS NOT</u> required.

- The proposed ordinance is required for compliance with Federal or State law or regulation (Florida Statute 336.09);
 The proposed ordinance relates to the issuance or refinancing of debt;
 The proposed ordinance relates to the adoption of budgets or budget
 - amendments, including revenue sources necessary to fund the budget;
 -] The proposed ordinance is required to implement a contract or an agreement, including, but not limited to, any Federal, State, local, or private grant or other financial assistance accepted by the municipal government;
 - The proposed ordinance is an emergency ordinance;
 - The ordinance relates to procurement; or
 - The proposed ordinance is enacted to implement the following:
 - a. Part II of Chapter 163, Florida Statutes, relating to growth policy, county and municipal planning, and land development regulation, including zoning, development orders, development agreements and development permits;
 - b. Sections 190.005 and 190.046, Florida Statutes, regarding community development districts;
 - c. Section 553.73, Florida Statutes, relating to the Florida Building Code; or
 - d. Section 633.202, Florida Statutes, relating to the Florida Fire Prevention Code.

If none of the boxes above are checked, then a Business Impact Estimate <u>IS REQUIRED</u> to be prepared by the using agency/office/department and submitted in the MBRC filing packet along with the memorandum request, legislative fact sheet, etc. A Business Impact Estimate form can be found at: <u>https://www.coj.net/departments/finance/budget/mayor-s-budget-review-committee</u>

0

Division Chief:	Raga Henter	
Prepared By:	(signature) Sandubord	
	(signature)	

Date: 2/7/24

ADMINISTRATIVE TRANSMITTAL

То:	MBRC, c/o the Budget Office, St. James Suite 325					
Thru:	Nina Sickler, P.E., Director Public Works					
	(Name, Job Title, Department)					
	Phone:	255-8748	E-mail:	nsickler@coj.net		
From:	Renee Hunter, Chief, Real Estate					
	Initiating Department Representative (Name, Job Title, Department)					
	Phone:	255-8234	E-mail:	reneeh@coj.net		
Primary Contact	Renee Hunter, Chief, Real Estate					
	(Name, Job Title, Department)					
	Phone:	255-8234	E-mail:	reneeh@coj.net		
CC:	Brittany Norris, Director of Intergovernmental Affairs, Office of the Mayor					
	Phone:	255-5000	E-mail:	BNorris@coj.net		

COUNCIL MEMBER / INDEPENDENT AGENCY / CONSTITUTIONAL OFFICER TRANSMITTAL

To:	John Sawyer, Office of General Counsel, St. James Suite 480					
	Phone: 904-255-5074	E-mail: jsawyer@coj.net				
From:						
	Initiating Council Member / Independent Agency / Constitutional Officer					
	Phone:	E-mail:				
Primary						
Contact	(Name, Job Title, Department)					
	Phone:	E-mail:				
CC:	Brittany Norris, Director of Intergovernmental Affairs, Office of the Mayor					
	Phone: 255-5000	E-mail: <u>BNorris@coj.net</u>				

Legislation from Independent Agencies requires a resolution from the Independent Agency Board approving the legislation.

Independent Agency Action Item: Yes No Boards Action / Resolution?

Attachment: If yes, attach appropriate documentation. If no, when is board action scheduled?

FACT SHEET IS REQUIRED BEFORE LEGISLATION IS INTRODUCED

Business Impact Estimate

This form must be posted on the City of Jacksonville's website by the time notice of the proposed ordinance is published.

ORDINANCE NUMBER TO BE ASSIGNED (2023-____) title of ordinance AN ORDINANCE CLOSING AND ABANDONING AND/OR DISCLAIMING AN OPENED AND IMPROVED PORTION OF PORTION OF AN ALLEY RIGHT-OF-WAY, ESTABLISHED IN THE PLAT OF HENDRICKS SUBDIVISION OF HOMESTEAD TRACT SOUTH JACKSONVILLE, AS RECORDED IN PLAT BOOK 2, PAGE 8 OF THE CURRENT PUBLIC RECORDS OF DUVAL COUNTY, FLORIDA, IN COUNCIL DISTRICT 5, AT THE REQUEST OF KAREN HIRSHBERG AND G. I. S. HOLDINGS INC.; PROVIDING FOR APPROVAL SUBJECT TO CONDITIONS; PROVIDING AN EFFECTIVE

Summary of the proposed ordinance: AN ORDINANCE AS REQUIRED UNDER FLORIDA STATUTE 336.09 CLOSING AND ABANDONING AND/OR DISCLAIMING AN OPENED AND IMPROVED PORTION OF PORTION OF AN ALLEY RIGHT-OF-WAY, ESTABLISHED IN THE PLAT OF HENDRICKS SUBDIVISION OF HOMESTEAD TRACT SOUTH JACKSONVILLE, AS RECORDED IN PLAT BOOK 2, PAGE 8 OF THE CURRENT PUBLIC RECORDS OF DUVAL COUNTY, FLORIDA, IN COUNCIL DISTRICT 5, AT THE REQUEST OF KAREN HIRSHBERG AND G. I. S. HOLDINGS INC.; PROVIDING FOR APPROVAL SUBJECT TO CONDITIONS; PROVIDING AN EFFECTIVE DATE.

An estimate of the direct economic impact of the proposed ordinance: \$2,091 CLOSURE APPLICATION FEE HAS BEEN DEPOSITED INTO THE GENERAL FUND. THIS LEGISLATION WILL NOT REQUIRE BUSINESSES TO INCUR ANY DIRECT COMPLIANCE COSTS NOR WILL ANY NEW CHARGES OR FEES BE ASSESSED BY THIS LEGISLATION FOR WHICH BUSINESSES WILL BE FINANCIALLY RESPONSIBLE.

Good faith estimate of the number of businesses likely to be impacted by the proposed ordinance: NONE OTHER THAN APPLICANT.

Additional information the governing body deems useful (if any): N/A